Soquel Town Hall



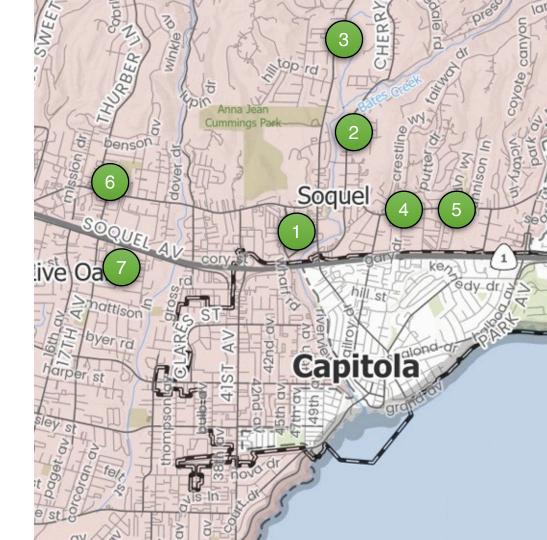


May 23rd, 2023

Agenda

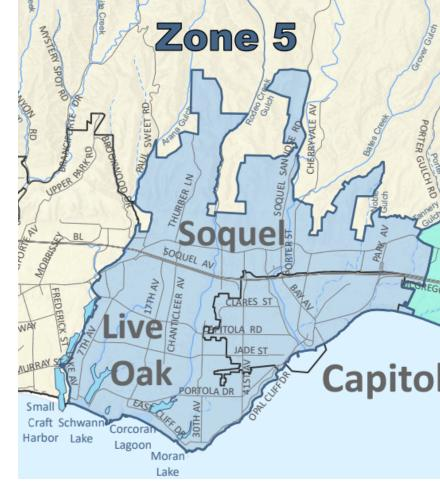
- 1. Soquel Creek Flood Control
- 2. Main St Repairs
- 3. Soquel San Jose Rd Safety
- 4. Soquel Dr Project
- 5. CSA 9E
- 6. Housing Element
- 7. Kaiser Update
- 8. County Budget Hearings

9. Q&A



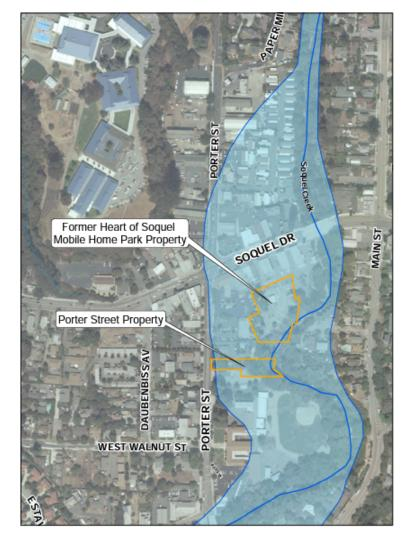
Soquel Creek Flood Control

- Storm water in the Soquel Creek area is managed by the Zone 5 Flood Control District.
- A Master Plan update will look at infrastructure options for the region. Public outreach will start this summer.
- Tree trimming in the creek will occur in the Sep/Oct timeframe.
- The Resource Conservation District is available to help with individual property consultations.





Soquel Village FEMA FLOODWAY



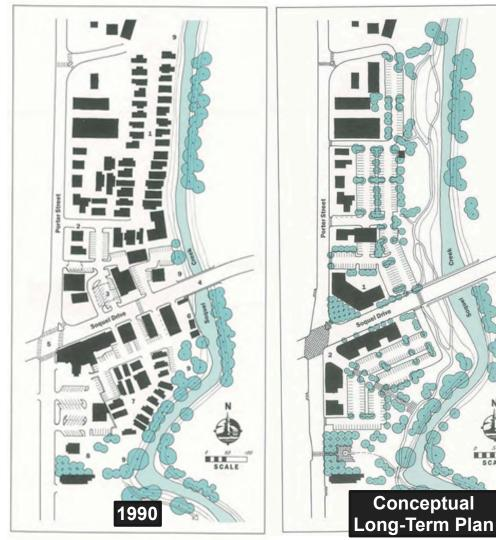


Conceptual Long-Term Plan

 1990 plan calls for systematically removing buildings from the flood plain and expanding the River Park and parking facilities adjacent to the creek.

> Summary of Reductions in Net Surface of Structures in the Soquel Village Floodway

Quadrant	NORTH	SOUTH	TOTAL
Existing Net	8,900	6,600	15,000
Phase 1	5%	27%	15%
Phase 2	65%	72%	68%
Phase 3	73%	79%	76%
Phase 4	71%	70%	72%



Main St Repairs

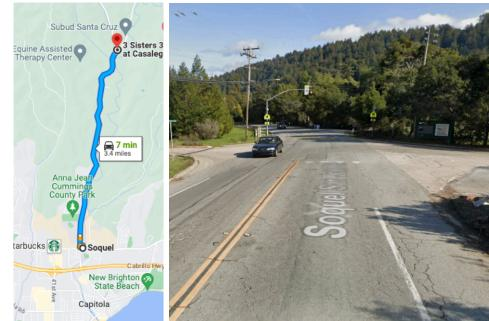
- Permanent bridge for Main St at Bates Cr in design. Goal to go to construction this year.
- Countywide stats:
 - 180 damaged road sites
 - 28 repaired
 - 45 under construction
- Budget impacts
 - \$80M of damage, approx. 20% or \$16M will be paid for with county funds.
 - Budgeted 22-23: \$1.1M
 - 23-24: \$2.9M, \$300K interest on FEMA money





Soquel San Jose Rd Safety

- Repaying from Soquel Dr to Laurel Glen fully funded and will be completed by summer 2024
- Safety options around Mt. School:
 - increased enforcement
 - trimming vegetation
 - checking speed feedback signs
 - Additional signage options turn chevrons, additional school sign in the public right of way, doubling prismatic markers in the middle of the road





Soquel Dr Congestion Buffered Bike Lane & Mitigation Project




- 22 smart lights
- 5 miles of buffered/ protected bike lanes
- 10 mid-block
 crossings with rapid
 flashing beacons and
 96 crosswalk
 upgrades
- Expected ground breaking this summer



County Service Area 9E (CSA 9E)

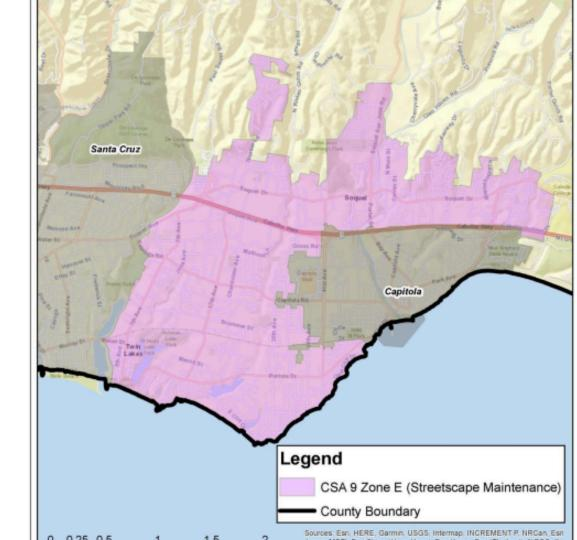
- What is a CSA?
- About CSA 9E
- Assessment Fees 1997-2023
- Proposed New Assessment Fees
- New Services
- Steps in the Election Process





About CSA 9E

- Formed in 1991 to provide streetscape maintenance services in the former Live Oak/Soquel Redevelopment Project Area.
- Includes 1,600 street trees
- Funded by an assessment fee paid by residents.



What is a CSA?

County Service Areas (CSAs) can be formed by residents who wish to pay for extra services that are not provided by their local government.

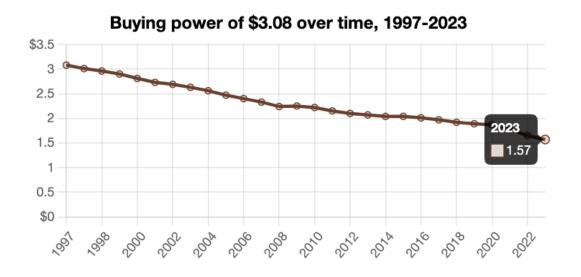
- There are 36 private road CSAS
- Sanitation CSAs
- CSA 48 County Fire for rural, unincorporated areas
- CSA 3 Road median maintenance, beach access maintenance, patrol and litter control services for Aptos Seascape





Buying Power

A cumulative price increase of **88.06%**. A dollar now only buys **53%** of what it could back then.





Assessment Fees 1997-2023

Parcel	Number of Parcels	Total Assessments	FY 2022-23 Amount
Single-Family	6,217	\$19,145	\$3.08
Multi-Family	3,634	\$17,161	\$1.85
Commercial	690	\$2,711	\$3.08
Lot/Vacant	44	\$2.43	\$1.54
TOTAL	10,685	\$39,260	



Proposed New Assessment

Parcel	Number of Parcels	Total Assessments	Proposed Amount
Single-Family	6,217	\$62,159	\$10
Multi-Family	3,634	\$46,381	\$5
Commercial	690	\$8,802	\$10.00
Lot/Vacant	144	\$8	\$5.00
TOTAL	10,685	\$117,350	



Steps in the Election Process

- 1. Prepare the Engineer's Report, ballots and residential mailing list: est. cost \$40,000.
- 2. Board of Supervisors approves the Engineer's Report and initiates election.
- 3. Ballots are mailed.
- 4. Public Hearing
- 5. Returned ballots are counted, Board of
 - Supervisors Certifies the vote.
- 6. Implement new assessments the following fiscal

year.





County Housing Element 2023

Table 1: 5 th Cycle RHNA Progress					
Income Level	5 th Cycle RHNA	Units Permitted	Percent		
Very Low	317	187	59%		
Low	207	192	93%		
Moderate	240	296	123%		
Above Moderate	550	367	67%		
Total	1,314	1,042	79%		

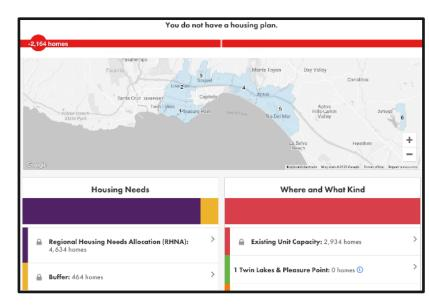
- 5th Cycle progress 1,042 units built of 1,314 planned (79%)
- 6th Cycle RHNA Goal 4,634 units (3.5x)
- **Why?** In the last 10 years wages have increased 40%, the price of housing 117%
- 74% of 5th cycle housing built by the private sector





County Housing Element - Next Steps

- Citizen Panel Meeting Apr 12th May 11th
- May 15th Public Meeting, Aptos Village Park
- May 31st Public Meeting, Virtual
- June 28th Public Meeting, Watsonville Civic Plaza
- Balancing Act tool available **now**!
- HE Administrative Draft will be public 30 days before submission
- Receive Updates, Submit Comments: <u>https://</u> <u>www.sccoplanning.com/PlanningHome/</u> <u>Housing/2023HousingElement.aspx</u>





Kaiser Update

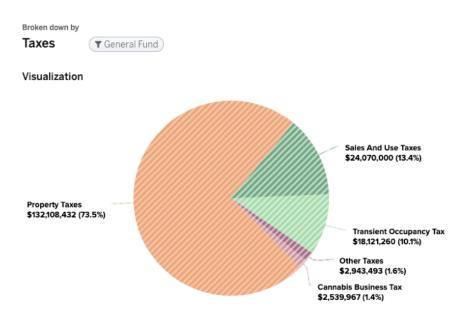
- Kaiser is not pursuing permits for a Live Oak facility.
- Kaiser focusing on expanding its existing clinics.
- Site on Soquel Ave remains zoned for 100 units of housing.
- Retained by current property owner.





County Budget Snapshot

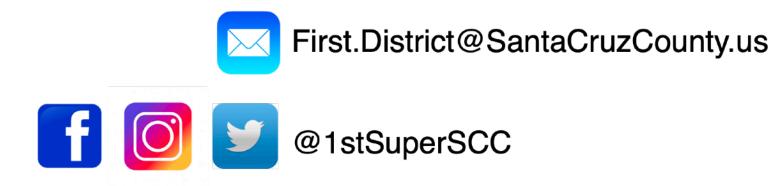
- \$1.1 billion budget but only \$180 million in General Purpose Revenues. For example:
 - Health and Human Services \$434 million budget - \$38 million in County contributions
 - Land Use and Community Development \$298 million - \$32 million in County contributions
- Notable investments include saving Watsonville Hospital, Childrens' Crisis Center, South County Government Center, Highway 1, Rail Trail
- \$12 million in salary and benefit increases
- Anticipate collecting \$14.5 million of \$67 million in outstanding (FEMA) reimbursements.
- Reserves are stretched





SUPERVISOR Manu Koenig Ist District





Thank You!



Aux Slides



CSA 9E New Service

•AREA 1: Maintenance Service every other month:

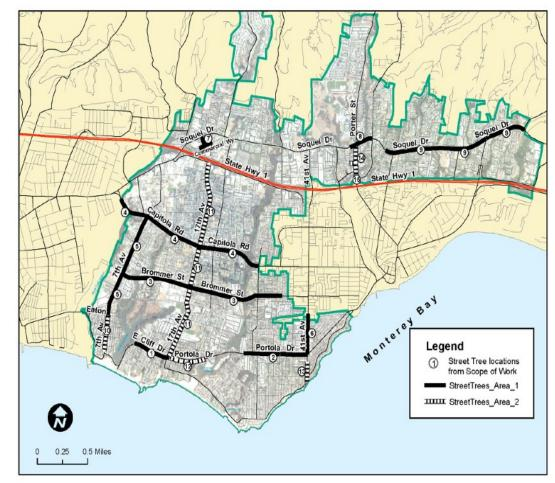
•AREA 2: Maintenance Service every quarter:

•ON CALL SERVICES: through the CSA9E bounders' for emergency work within the roadway:

•*Landscaping - Area 1, Area 2, and On Call Services. Service frequency will be dependent on assessment funding. In Area 1, twice a month to monthly. In Area 2, monthly to quarterly services.

•**Sidewalks Repair - Many of the sidewalks within the 9E boundary require repair.

•*****Tree Maintenance**- Trimming on a 2to-5-year rotating schedule.





HWY 1 Ground Breaking





HWY 1 Ground Breaking



Figure 1 - Phase 1 Project includes auxiliary lanes and a bus on shoulder facility in both directions of Highway 1 (41st Avenue to Soquel Drive), retaining walls, soundwalls, and a new bicycle/pedestrian overcrossing at Chanticleer Avenue

- Phase 1 Started!
- Phase 2 Summer/Fall

Phase 3 - \$30 million federal "mega grant" secured, EIR in progress, will hear about SB1 grant by June.



East Cliff Construction



• Entire project (sewer collector and paving) currently scheduled for completion by mid-December. Paving and striping could be delayed until Spring 2024 by rain.



Rail Trail Update

- RTC will vote on Segments 8 & 9 EIR on Thursday, May 4th
- Segment 9 (San Lorenzo 17th Ave) trail next to rail road tracks would require the removal of approximately 400 trees. Compare to 70 removed recently on Highway 1.
- Permits required by Coastal Commission, State Water Resources Control Board and State Fish and Wildlife.
- TIRCP state grant announcements expected by June.
- Segment 12 (Aptos Village) virtual open house May 2nd, Public Hearing May 4th.
- Segment 10 & 11 Draft EIR October
- Construction expected no sooner than Fall '24



